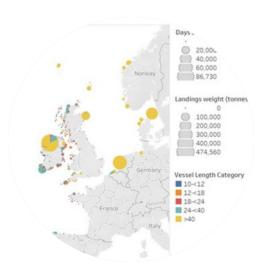
# Putting fishing communities on the map in ICES regions

Marloes Kraan and WGSOCIAL

**MSEAS 2024** 









# Why good idea to map fishing communities?

Don't need to explain right?
 Marine socio-ecological
 systems, EBFM [think of Jason Link's talk]

 Putting communities on the map, simple tool to start visualizing social (and economic) impact of fisheries and of change (i.e. policy) provides a unit of analysis for more social data



Particularly because humans are part of the ecosystem too.

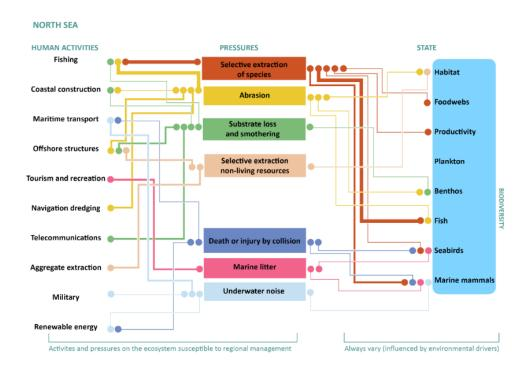


Thébaud et al 2017 - https://academic.oup.com/icesjms/article/74/7/1965/305 8980



# Why good idea to map fishing communities?

- Don't need to explain right? Marine socio-ecological systems, EBFM
- Putting communities on the map, simple tool to start visualizing social (and economic) impact of fisheries and of change (i.e. policy) provides a unit of analysis for more social data
- Fisheries often portrayed as high pressure (on ecosystem) but it also 'delivers'





# Next quest... how to define fishing community?



# Defining fishing community

 Defining fishing community & describing multidimensional characteristics of FC

Choose place-based approach

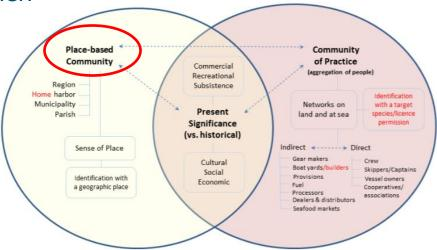


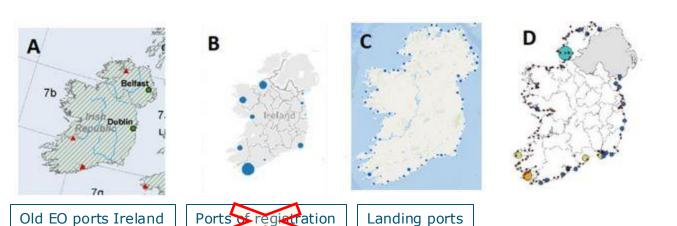
Figure 5.1. Fishing community conceptual model: Dimensions of the social landscape of fishing communities.



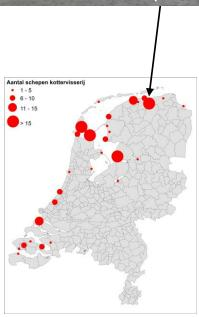
# Operational definition fishing comm

Method developed feasible for all ICES regions:

#### **Landing ports**





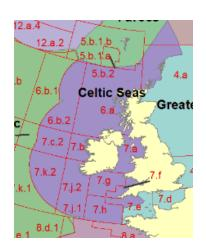


Nr of cutters per fishing community (2022)



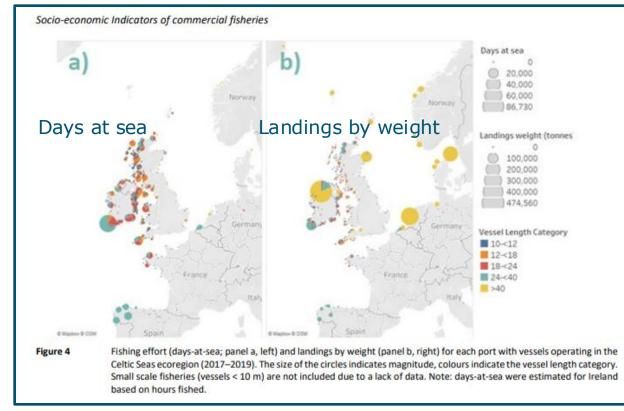
### ICES Ecosystem overviews showing fishing communities

# And the impact of fishing on society



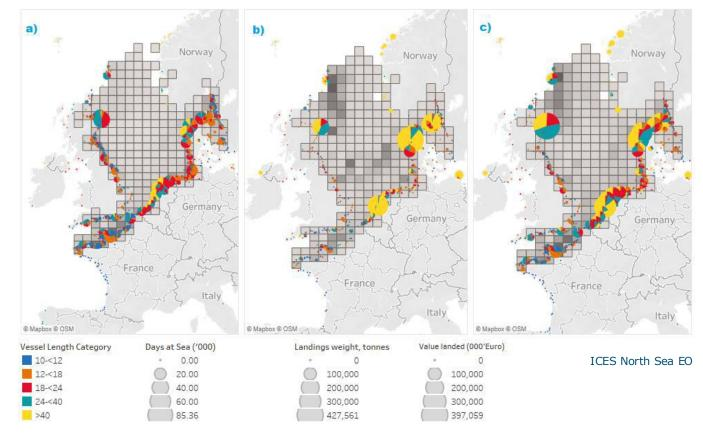


https://ices-library.figshare.com/articles/report/Greater North Sea Ecoregion Ecosystem overview/18629543



### ICES Ecosystem overviews showing fishing communities

And the impact of fishing on society





## What else is happening

Seawise project the ICES appro Yet using a different definition


MANAGEMENT

nalysis of fishing communities, using

0 0 .

National fisheries profiles

STEFC EWG social











# Is it perfect? Nope... but at least things move!

#### Limitations

- SSF not shown / what about LDF / recreational fishing / hand picking
- Landing port what about lorry's bringing landings elsewhere (i.e. Belgian fleet)
- Access to data of non-EU countries
- Not interactive
- No understanding of WHY!
- How to deal with flagvessels?
- Which other communities should play a role?

Realise that these limitations and questions only 'come up' because we have something on the map now & also people start asking for more indicators to be shown – as the maps we now have result in more questions to be asked



#### Thanks!



marloes.kraan@wur.nl



MarloesKraan



www.marloeskraan.eu

Marloes Kraan, Lisa Colburn, Amber Himes-Cornell, Cristina Pita, Debbi Pedreschi, Arina Motova, Emmet Jackson, Edd Hind, Nathalie Steins, Katell Hamon (WGSOCIAL)



